


Chronicling Female Agency with Satellite Images and Photographs from Google Earth

Donald Patrick Albert, Department of Environmental and Geosciences, Sam Houston State University, USA



Abstract. Teehuteatuaonoa, aka Jenny, was one of twelve Polynesian women accompanying HMAV *Bounty* mutineers to Pitcairn Island on January 15, 1790. Her accounts increased our knowledge of *Bounty's* sailing track post-mutiny and island life during her nearly three decades (1790-1817) on Pitcairn Island (Albert 2021a). Jenny is the most traveled of *Bounty's* women, and first to return to Tahiti after almost 30 years. Jenny's journey is chronicled with satellite images and photographs from Google Earth. Her journey encompassed 15 links for a total of 24,090 km or 60% of the Earth's circumference. The longest link was 7,400 km on the American *Sultan* from Coquimbo, Chile, to The Marquesas. Jenny's life provides an example of strong female agency during a male-dominated era (late 1700s – early 1800s) when women's voices were socially and institutionally repressed (Albert, 2021b).



Figure 1. Jenny's South Seas Journey, Google Earth Project.



Figure 2. Jenny by sculptor Robert Brown, employing romanticized Western perspective.

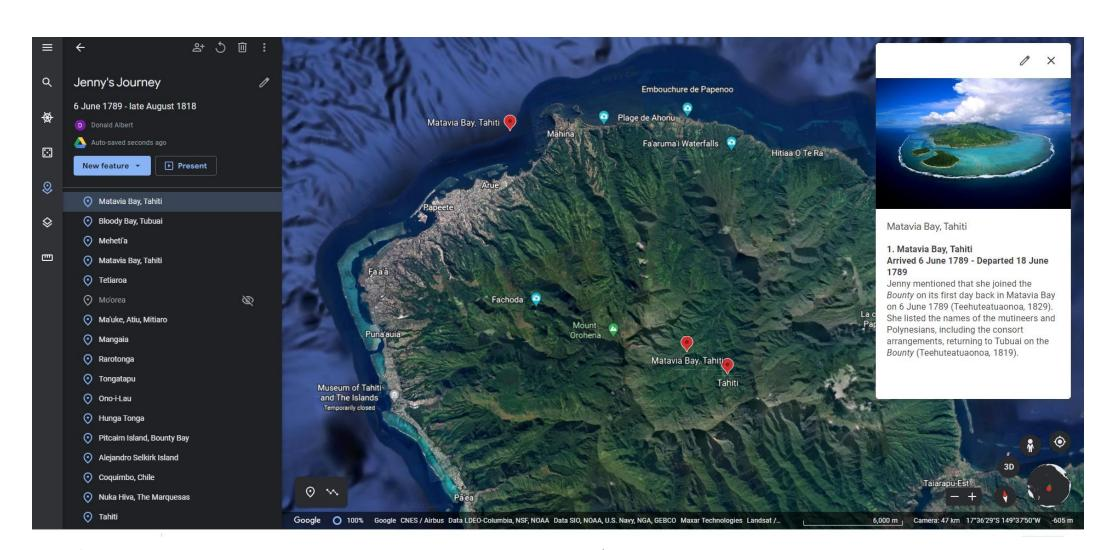
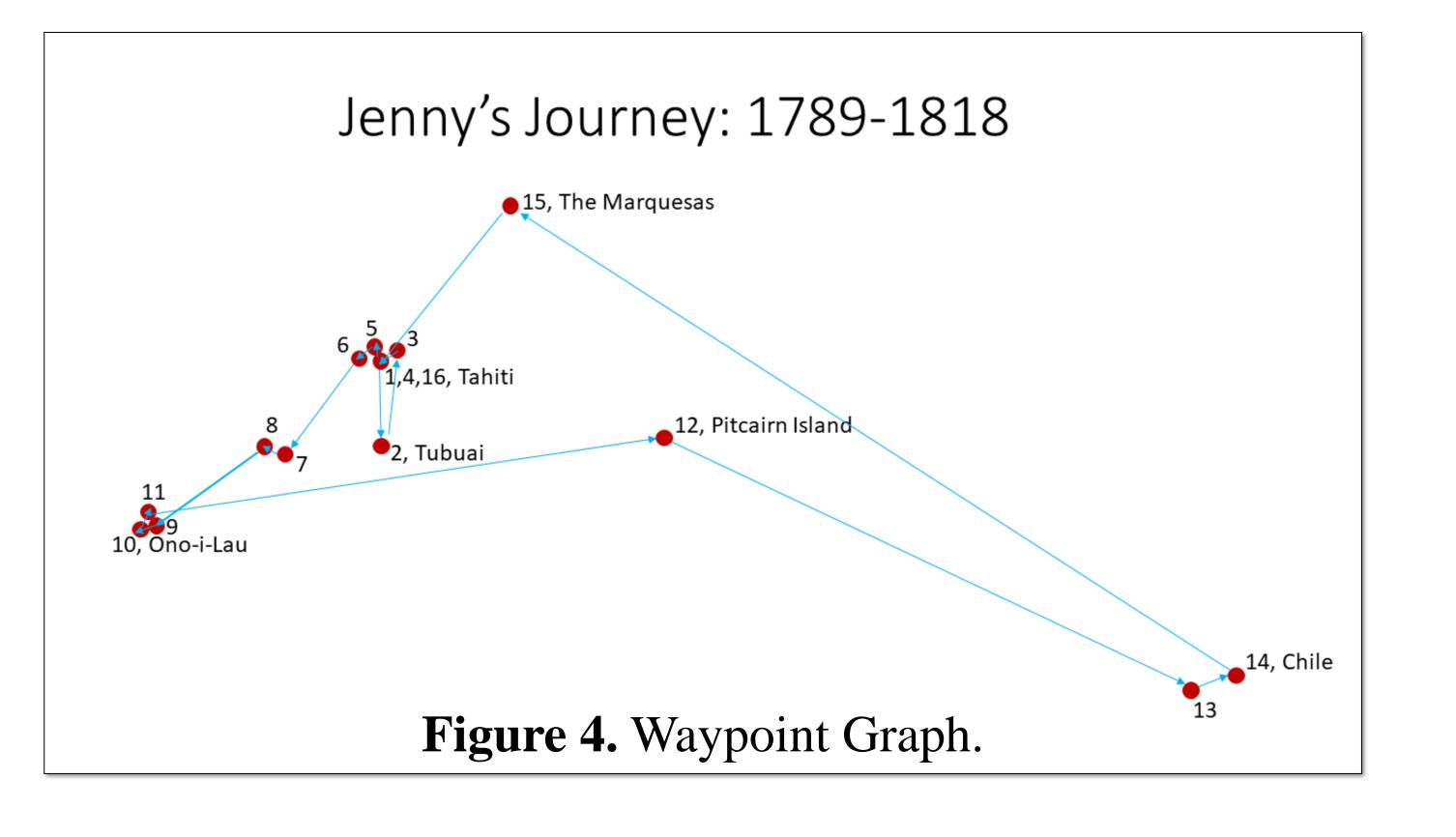


Figure 3. Google Earth's Project interface showing display functionality: map scale (- or +), direction, perspective (2D or 3D), Street View (bottom right), photo/text box (top right), distance and other tools (far left column), and table of contents (near left column). See Albert 2021b to access the Google Earth Project titled "Jenny's Journey." *Source:* Google Earth, January 17, 2023.

From	To	Distance
		(km)
Matavia Bay,	Bloody Bay, Tubuai	645
Tahiti		
Bloody Bay	Meheti	620
Meheti	Matavia Bay	160
Matavia Bay	Tetiaroa	55
Tetiaroa	Moorea	55
Moorea	Mangaia	960
Mangaia	Rarotonga	205
Rarotonga	Tongatabu	1,600
Tongatabu	Ono-i-Lau	375
Ono-i-Lau	Hunga Ha'apai &	345
	Hunga Tonga	
Hunga Ha'apai &	Bounty Bay, Pitcairn	4,455
Hunga Tonga	Island	
Pitcairn Island	Massa Fuero	4,830
Massa Fuero	Coquimbo, Chile	1,000
Coquimbo	The Marquesas	7,400
The Marquesas	Tahiti	1,385

Table 1. Great circle distance between waypoints.



Waypoints	Places	Cumulative Distance (km)	Year
	_	Distance (km)	
1	Matavia Bay,	0	1789
	Tahiti		
2	Bloody Bay	645	1789
3	Meheti	1,265	1789
4	Matavia Bay	1,425	1789
5	Tetiaroa	1,480	1789
6	Moorea	1,535	1789
7	Mangaia	2,495	1789
8	Rarotonga	2,700	1789
9	Tongatabu	4,300	1789
10	Ono-i-Lau	4,675	1789
11	Hunga	5,020	1789
	Ha'apai &		
	Hunga Tonga		
12	Pitcairn	9,475	1790
	Island		
13	Massa Fuero	14,305	1817
14	Coquimbo,	15,305	1817
	Chile		
15	The	22,705	1818
	Marquesas		
16	Tahiti	24,090	1818

Table 2. Waypoint, place, cumulative distance, and year.

- Joined Adam Smith (John Adams) on Bounty (1)
- <u>Switched</u> love interest to Isaac Martin between Tubuai and Pitcairn Island (2-12)
- Denied Ned Young's request to bury mutineer's skull (12)
- <u>Tore</u> planks off her house to construct boat used in failed attempt to leave Pitcairn (12)
- <u>Cultivated</u> traditional crops including "cloth plant" (12)
- <u>Plotted</u> with Young to kill the last two Polynesian men (12)
- <u>Instructed</u> children on tapa production and design (12)
- <u>Convinced</u> Captain Reynolds of *Sultan* to transport her to the Spanish Main and The Marquesas (12-15)
- <u>Secured</u> passage on the British ship *King George* from The Marquesas to Tahiti (15-16)
- Allowed interviews with (16)
 - Reverend Henry Nott and Captain Peter Dillon
 - a "Sydney 'gentleman"
- Relayed violent past to Russian officer and explorer (16)

Table 3. Jenny's Agency and Waypoints.

- vehement indignation
- boasted of her vengeance

	1. Matavia Bay, Tahiti	
* • • • payanawa in "Francia Andreas de Serio a de Serio (nado Francia Prancia)	Arrived 6 June 1789 - Departed 18 June 1789	
	Jenny joined the <i>Bounty</i> on its first	
	day back in Matavia Bay on 6 June	
0 N N N N N N N N N N N N N N N N N N N	1789. She listed names of the	
	mutineers and Polynesians, including consort arrangements,	
	returning to Tubuai on <i>Bounty</i> .	
	2. Bloody Bay, Tubuai	
* * *** A management of the Contract of the Co	Arrived 23 June 1789 - Departed	
	17 September 1789	
	Jenny mentioned construction of	
0 M 0 M M	two structures and a fort and described a failed scheme to	
	capture <i>Bounty</i> .	
	3. Offshore from Meheti on 20	
* Managagements in the control of the control	September 1789	
	Just east southeast of Matavia Bay,	
and it	stores, arms and ammunition from	
D B C B B	Bounty were divided among those electing to remain in Tahiti.	
	4. Matavia Bay, Tahiti, Arrived 22	
	September 1789 - Departed 23	
	September 1789	
	Sixteen individuals were shuttled	
* * ** ** ** ** ** ** ** ** ** ** *	onshore with possessions. Fletcher	
	Christian requested Peter Heywood transmit "certain matters" to his	
	family should he return to Britain.	
	After sunset, with <i>Bounty's</i> cable	
	cut, she drifted further offshore; an	
	intrepid woman jumped	
	overboard.	
	5. Tetiaroa (offshore), 26 miles	
* • • • • • • • • • • • • • • • • • • •	north of Matavia Bay, 23 September 1789	
	Consort assignments were	The said the said to the said
	confirmed with one woman for	
© No. 100-11-1-1-101-1-1-1-101-1-1-1-1-1-1-1-	each mutineer and three women	
	to share between six Polynesian	apper
	men.	
O a subgraphina in California del processo del consecuciona del consecución del consecuci	6. Moorea (offshore), just over 30	
	miles southwest Tetiaroa and 9 miles west of Tahiti, 23 September	
	1789	
DA STATE OF THE ST	Six "rather ancient" women	
	allowed to depart on an	
	approaching canoe, after which	
	Bounty sailed westward.	
	7. "Purutea" - offshore Mangaia,	
	Cook Islands.	
	While Purutea "could have been Rarotonga" Maude (1958) initially	
	Rarotonga," Maude (1958) initially thought it could be Mauke, Atiu, or	
	Mitaro, but Edwin Gold's	
	acquisition of <i>The English Physician</i>	
	<i>Enlarged</i> (1784) in 1946 from	
	Mangaia convinced Maude	
	otherwise. Local tradition thought the medical reference derived from	
	'papaa ship like a garden,' a fitting	
* A and pagementaria (COSSES) ACCORDED ACCORDED ACCORDED DATA OF A COSSES ACCORDED ACCOR	description of the <i>Bounty</i> . Here	
	(Purutea?) an unfortunate incident	
	occurred revealing that at least one	
	of the mutineers, never named,	
	of the mutineers, never named, was indeed a despicable human	
Section 2 and 2 and 3 an	of the mutineers, never named, was indeed a despicable human being. A native was standing on the	
A STATE OF THE PARTY OF THE PAR	of the mutineers, never named, was indeed a despicable human being. A native was standing on the gunwale showing off to his	
	of the mutineers, never named, was indeed a despicable human being. A native was standing on the	
	of the mutineers, never named, was indeed a despicable human being. A native was standing on the gunwale showing off to his companions a pearl-buttoned	
	of the mutineers, never named, was indeed a despicable human being. A native was standing on the gunwale showing off to his companions a pearl-buttoned jacket just received from Fletcher Christian. In an act of sheer meanness, a mutineer shot dead	
	of the mutineers, never named, was indeed a despicable human being. A native was standing on the gunwale showing off to his companions a pearl-buttoned jacket just received from Fletcher Christian. In an act of sheer meanness, a mutineer shot dead this native causing him to fall	
	of the mutineers, never named, was indeed a despicable human being. A native was standing on the gunwale showing off to his companions a pearl-buttoned jacket just received from Fletcher Christian. In an act of sheer meanness, a mutineer shot dead	

lost all authority."

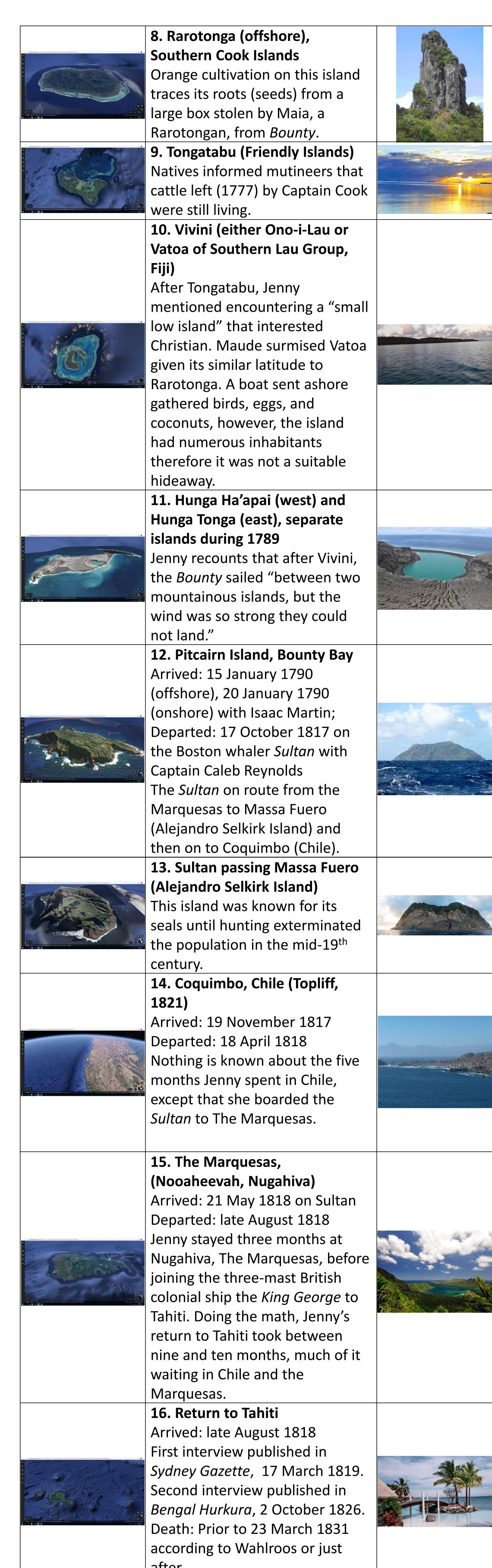


Table 5. Google Earth's satellite images and photographs for each of Jenny's waypoints. *Source* satellite images and photographs from Google Earth (last accessed 16 January 2023).